LEAGUE OF CITIES

Engineering and Public Works

FY 2018 Programs and Services

David Ricks, P.E.

County Engineer

26 SEPTEMBER 2018

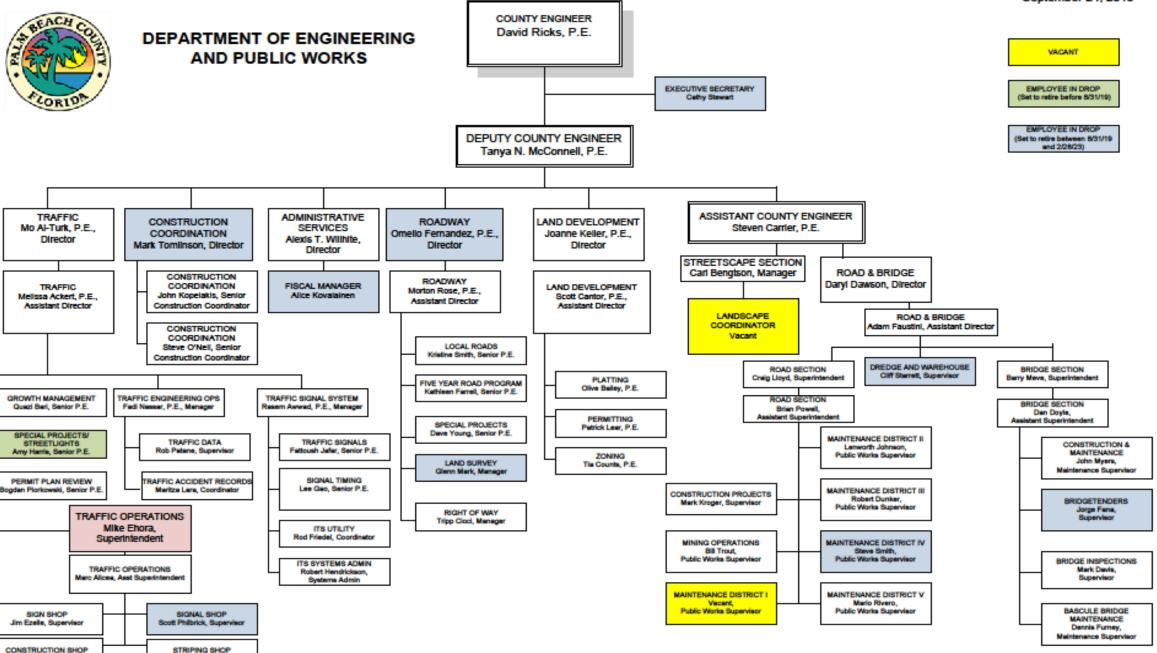
Department Overview

| | Budget | Positions |
|---|----------------|-----------|
| Total Budget | \$52,226,110 | 440 |
| Total Revenues | (\$13,417,475) | |
| Total Gas Tax | (\$27,394,000) | |
| Total Ad Valorem | \$15,414,635 | 368 |
| | | |
| Executive Office and Administrative Services Net Ad Valorem | \$2,054,140 | 19 |



Dan Menn, Supervisor

Richard Conner, Supervisor





Road and Bridge

| | Budget | Positions |
|----------------------|----------------|-----------|
| Total Budget | \$22,391,207 | 187 |
| Revenues and Gas Tax | (\$13,730,454) | |
| Net Ad Valorem | \$8,660,753 | 187 |

Road Section

- Annual Resurface / Pathway and Minor Construction Office
- Maintenance
 - 3,500 lane miles of paved roads
 - 40 lane miles of shell rock roads
 - 4 miles of milling roads
 - 190 miles of asphalt pathways
 - 2,250 miles of concrete sidewalks
 - mow 2,500 acres of Road right of way
 - Countywide Stormwater Drainage System
 - North and South Sand
 Transfer Pumping Stations

Bridge Section

- Bridge Tending
 - Staffs the Bascule Bridges with Bridge Tenders 24 hours a day 7 days a week
- Maintenance
 - 8 Bascule Bridges over the Intracoastal Waterway
 - one Swing Bridge at Point Chosen
 - 304 various types of fixed structures
 - Guardrails
 - Sidewalks/Pathways
 - L-2 Stormwater Pump Station





Traffic Engineering and Operations

| | Budget | Positions |
|----------------------|----------------|-----------|
| Total Budget | \$22,026,505 | 132 |
| Revenues and Gas Tax | (\$18,665,369) | |
| Net Ad Valorem | \$3,361,136 | 132 |

- Intelligent Transportation System
 - real time control and monitoring of 850 traffic signals, 166
 CCTV installations and other ITS devices connected over 500 miles of fiber-optic communications network





- Roadside Vendor Program
- Traffic Calming Program
- Annual Pathway Program

- Designing, installing, and maintaining
 - Signalization of more than 1,100 traffic signal devices and over 70 coordinated signal systems
 - Pavement markings
 - Signing



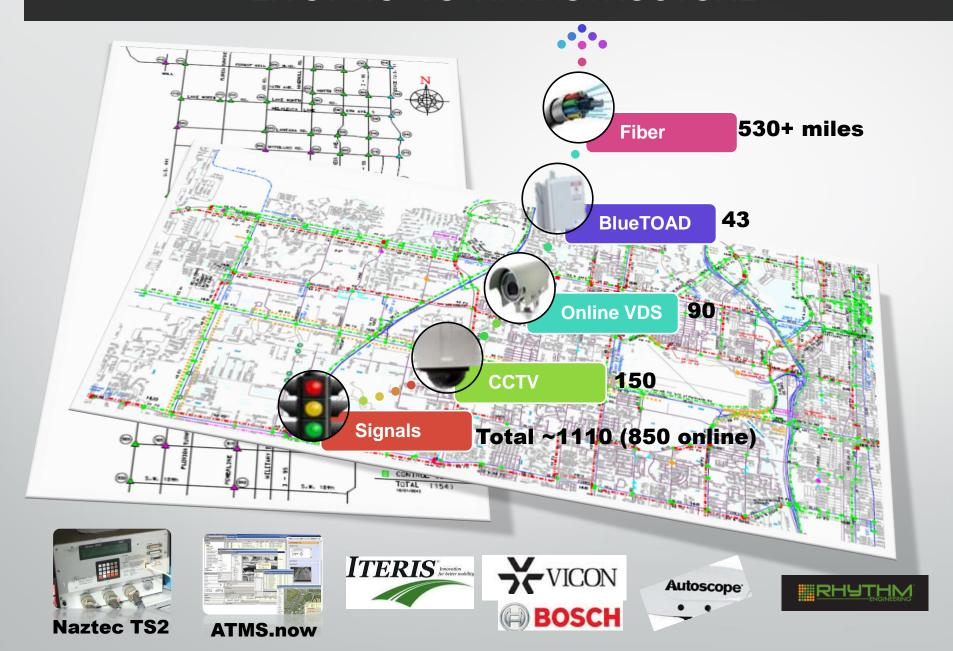


- Traffic Analysis and Performance Standards
 - Major road construction projects
 - Land development
 - Site planning
 - Transportation planning
- Street Lighting
- Traffic Accident Records





EXISTING ITS INFRASTRUCTURE



Land Development

| | Budget | Positions |
|----------------|---------------|-----------|
| Total Budget | \$1,936,828 | 16 |
| Revenues | (\$1,150,000) | |
| Net Ad Valorem | \$786,828 | 16 |

Permitting

 Construction, maintenance, encroachments and landscaping within County maintained road rights of way

Platting

- Platting and approval of construction plans for residential and commercial subdivisions proposed within unincorporated areas of the County for conformance to current criteria
 - Per Article 11, staff has 30 days to review submittals and return to developer

Zoning

- Engineering review of Zoning applications
- Customer Service
 - Abandoning plats, roads and easements; Due diligence

| Δ. | ARDEN P.U.D. PLAT 1 BEING A PARCEL OF LIND, LYING IN SECTIONS 21, 22, 27, 28, 33 AND 34, TOWNSHIP 45 SOUTH, RANGE 40 EAST, PAUM BEACH COUNTY, FLORICA. | MART I BACET IS GARET IS 45 |
|--|--|--|
| 5 00 00 00 10 10 10 10 10 10 10 10 10 10 | SHEET 14 OF 20 MATCH TO SHEET 13 | MARTY SHEET OF SHEET IN ACCOUNTS TO ACCOUNT |
| TRACT TO 15255 | A COLUMN | 94071 940715 940716 000000 000000 00000 00000 00000 00000 0000 |
| CAME OF DESCRIPTION OF TAXABLE PARTY OF | TRACT FO | - mg2 (7mm / |
| TRACT'O 2" PERSON NAMED IN | TRACT L.F | |
| SO SE SERVICIO DE LE SERVICIO DE LE CONTROL | WENT BUILDINGS OF THE PROPERTY | |
| | TRACTUS DESCRIPTION OF THE PROPERTY OF THE PRO | A 77 |
| 3 1 | | SHE TO LEE |
| THACTON DE COMME | TRACT FO | TRACT B TRACT FO |
| with the second | ### FRACT 4 miles 1 mi | |
| | AMAZONANI DE AMAZO | |
| | | Married State of Stat |
| (A) | THE STATE ST | DO COORDANIENCIA |
| 100 Sept. 100 Se | EVAND (STATE ROAD 60) EMBERGE Control of the Con | MARKENDER MINISTRATION MINISTRAT |
| | - February | MONAR, 9, MARIET 14 |
| in the second se | 6 monography projects (1997) Totally of 10 monot in 6 - Park Mike manager regards; monotor 10 complicities | A AMERICA FOR SERVICE AND A SE |

| | FY 2017 |
|---|---------|
| Public Hearing Applications | 170 |
| Development Review Office Applications | 182 |
| Permits Issued | 819 |
| Abandonments Reviewed | 28 |
| Plats Recorded | 50 |
| Plats Reviewed for Technical Compliance | 53 |
| | |



Streetscape Section

| | Budget | Positions |
|----------------------|---------------|-----------|
| Total Budget | \$3,622,150 | 14 |
| Revenues and Gas Tax | (\$3,070,371) | |
| Net Ad Valorem | \$551,779 | 14 |

- Maintain 72 Irrigation Pump stations and 5 Telemetry control towers.
- Remove over 50 Tons of trash from Public Road and Public Property per year through an annual landscaping contract.
- Maintain a 13 acre tree farm allowing the County to accept tree donations for use in our beautification programs and for tree rehabilitation purposes.





- Maintain 150 miles of beautified median landscaping on County thoroughfare roads.
- Maintain 44 miles of beautified median landscaping on Florida State Highway systems through reimbursable agreements.
- Maintain over 10,700 beautification trees
 - Sequester over 100 tons of Carbon per year
 - Provided the net cooling effect of 85,000 room sized air conditioners operating 20 hours a day.
- Florida Green Building Coalition practices
 - All 72 irrigation pump stations equipped with rain 'cutoff' sensors and are equipped with flow sensors which are monitored and logged for water usage (shallow aquifer withdrawal) and time of operations.
 - Uses reclaimed water for irrigation where available.
 - All Construction Coordinators, Irrigation Techs, Crew Chief and Professionals are trained in "Florida Friendly" Practices.
- Landscape Architectural and Environmental support for other Divisions and Sections of Engineering Department, as well as ERM and Planning Zoning & Building.

Roadway Production





| | Budget | Positions |
|----------------------|---------------|-----------|
| Total Budget | \$3,002,324 | 52 |
| Revenues and Gas Tax | (\$3,002,324) | |
| Net Ad Valorem | \$0 | 0 |

 Division has 142 projects which are presently under design, Right-of-Way Acquisition or Construction.

Five Year Road Program

- Design/Study 63 active projects
- Right-of-way -216 parcels in the acquisition process
- Construction 40 Projects under construction at a cost of \$57 million providing 20 lane miles of additional roadway.

Sections

- Thoroughfare Roads
- Right-of Way Acquisition
- Land Survey

- Contracts
- Special Projects
- Local Roads

Construction Coordination





| | Budget | Positions |
|----------------------|-------------|-----------|
| Total Budget | \$990,708 | 20 |
| Revenues and Gas Tax | (\$990,708) | |
| Net Ad Valorem | \$0 | 0 |

- Ensures that County, State, and required standards and specifications are applied and adhered to for the construction of:
 - Thoroughfare roads
 - Bridges
 - Minor street improvements
 - Housing and Economic Sustainability projects
- Monitors construction within County-permitted subdivisions, and within County rights-of-way for compliance with plans, specifications, and permit requirements.

| Type | Number of Projects | Total Budget |
|-------------------------|-----------------------|--------------|
| Active Construction | 19 | \$41,821,711 |
| Bid Projects (Upcoming) | 7 | \$25,210,378 |
| Total | 26 | \$67,302,089 |



FIVEYEAR ROAD PROGRAM ESTIMATED COSTS

•FY 2018 \$60,660,000

•FY 2019 \$95,981,000

•FY 2020 \$71,060,000

•FY 2021 \$42,590,000

•FY 2022 <u>\$43,430,000</u>

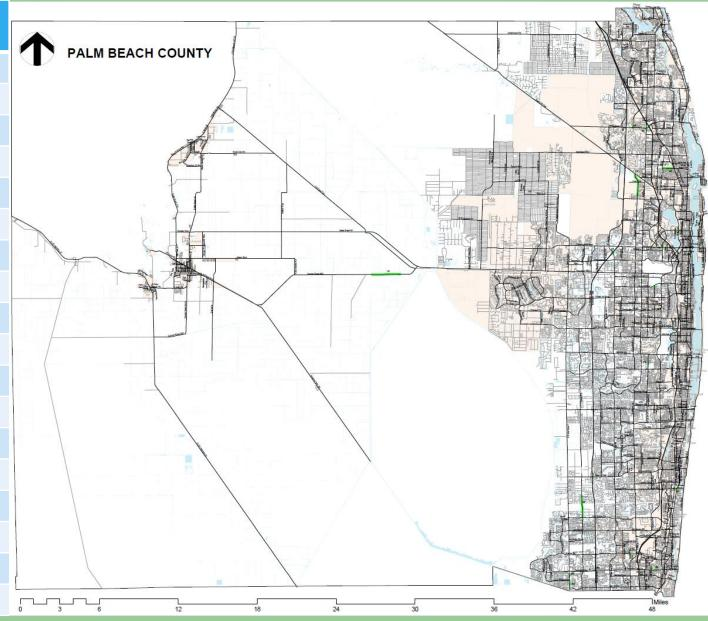
TOTAL (FY18- FY22) <u>\$313,721,000</u>



COUNTYWIDE CONSTRUCTION PROJECTS MAP (FY 18)

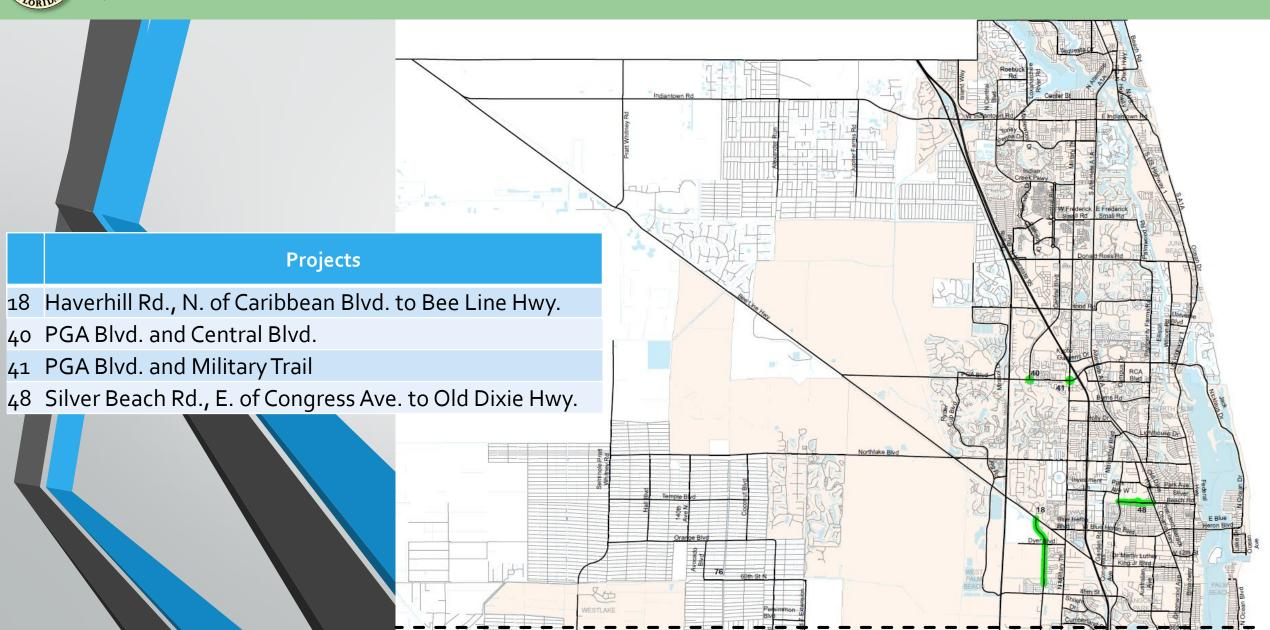
Projects

- 1 Atlantic Ave. and Florida's Turnpike
- 2 Australian Ave. and Palm Beach Lakes Blvd.
- 7 Congress Ave., North of Okeechobee Blvd. to Ware Dr.
- 10 CR880, 3.7 Mi. W. of SR 80 to 1.5 Mi. W. of SR 80
- 11 Davis Rd. over LWDD L-6 Canal
- 15 Glades Rd. and Butts Rd.
- 18 Haverhill Rd., N. of Caribbean Blvd. to Bee Line Hwy.
- 22 Jog Rd., over Florida's Turnpike
- 30 Lyons Rd., Clint Moore Rd. to N. of LWDD L-39 Canal
- 38 Palmetto Park Rd., SW 7th Ave. to SW 5th Ave.
- 40 PGA Blvd. and Central Blvd.
- 41 PGA Blvd. and Military Trail
- 44 Sandalfoot Blvd./SR 7 over LWDD E-1 Canal
- 48 Silver Beach Rd., E. of Congress Ave. to Old Dixie Hwy.
- 50 S.W. 3rd. St./SR 7 over LWDD E-1 Canal
- 67 Linton Blvd. and S. Federal Hwy.
- 68 Palmetto Park Rd. & Boca Rio Rd.
- 72 Lawrence Rd., over LWDD L-17 Canal



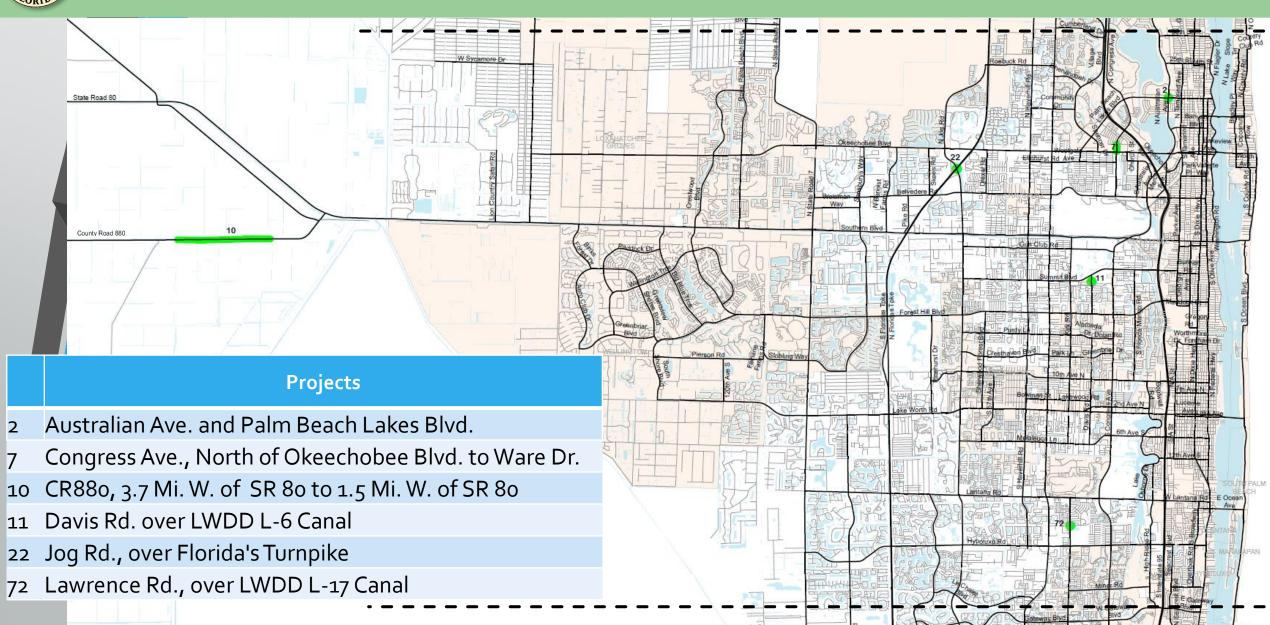


NORTH COUNTY CONSTRUCTION PROJECTS MAP (FY 18)





CENTRAL COUNTY CONSTRUCTION PROJECTS MAP (FY 18)

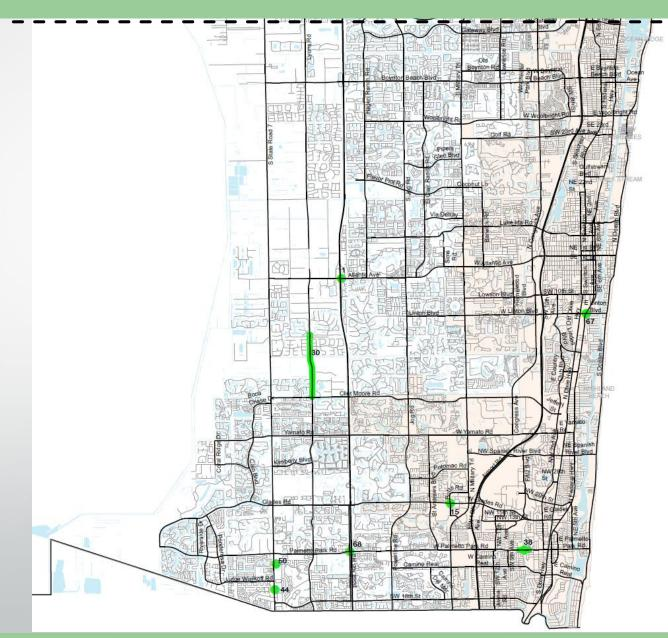




SOUTH COUNTY CONSTRUCTION PROJECTS MAP (FY 18)

Projects

- 1 Atlantic Ave. and Florida's Turnpike
- 15 Glades Rd. and Butts Rd.
- 30 Lyons Rd., Clint Moore Rd. to N. of LWDD L-39 Canal
- 38 Palmetto Park Rd., SW 7th Ave. to SW 5th Ave.
- 44 Sandalfoot Blvd./SR 7 over LWDD E-1 Canal
- 50 S.W. 3rd. St./SR 7 over LWDD E-1 Canal
- 67 Linton Blvd. and S. Federal Hwy.
- 68 Palmetto Park Rd. & Boca Rio Rd.



Engineering Sales Tax Projects

Bridges \$ 43.4 m (27)

Roads (Resurfacing) \$ 77.6 m (121)

Roads (Restriping) \$ 9.0 m (many)

Pathways \$ 5.0 m (8)

Signals & Signal Systems \$ 15.0 m (17)

Street Lighting \$ 12.0 m (many)

CR 880 Canal Bank Stabilization \$ 5.0 m


Belvedere Road Canal Piping \$ 1.0 m

Drainage (Pipe Repairs) \$ 3.0 m (4)

Drainage (Improvements) \$ 25.0 m (8)

TOTAL \$ 196.0 m





Engineering Sales Tax for FY 2018

Bridge Design

- Wabasso Dr. over LWDD L-2 Canal
- Belvedere Rd. over E-3 Canal
- Prosperity Farms Rd over SFWMD C-17 Canal

Road Restriping – various locations countywide

Drainage Pipe Replacements – various locations countywide

Streetlighting (replace high pressure sodium with LED) – various locations countywide

Signals

- Blue Heron Blvd & Riviera FS #2
- Boynton Beach Blvd & Seacrest Blvd
- School Zone System upgrade
- Upgrade Video Detection

Road Resurfacing

- Cannon Gate (residential roads)
- Congress Ave: Lake Ida Rd to Summit Dr
- Congress Ave: Miner Rd to S of Hypoluxo Rd
- Community Dr: Haverhill Rd to Military Trl
- Duda Extension: CR 880 to Gator Blvd
- Military Trl: Hypoluxo Rd to Lake Worth Rd
- Military Trl: South County Line to Palmetto Park Rd
- Northlake Blvd: Military Trl to Beeline Hwy
- Okeechobee Blvd: Sem Pratt Whitney Rd to Royal Palm Beach Blvd
- Lawrence Rd: Boynton Beach Blvd to Lantana Rd
- Randolph Siding Rd: 110th to Jupiter Farms Rd
- Old Boynton Rd: Knuth Rd to Congress Ave
- Pratt Whitney Rd: Indiantown Rd to N County Line
- Sam Center Rd: CR 880 to Gator Blvd
- Summit Blvd: Military Trl to Congress Ave
- Golf Rd: Military Trl to Congress Ave
- 2 miles of CR 880
- 2 miles of Browns Farm Rd

QUESTIONS?